

MetroGIS Coordinating Committee: Meeting Minutes

Thursday, January 22, 2015, 1 PM-3:30 PM
Metro Counties Government Center, 2099 University Avenue, St Paul
[Draft Minutes]

Members Attending:

Dave Brandt, Washington County (Vice Chair)

Mark Kotz, Metropolitan Council

Nancy Read, Metro Mosquito Control District

Randy Knippel, Dakota County

Carrie Magnuson, Ramsey-Washington-Metro WSD

Dan Ross, MnGeo

Brad Henry, University of Minnesota

Hal Busch, City of Bloomington/Metro Cities

David Bitner, db Spatial LLC

Sally Wakefield, Non-Profit Representative

John Slusarczyk, Anoka County

Jim Fritz, Xcel Energy

Erik Menze, Resource Data, Inc. (alt. for Eric Haugen) Gordy Chinander, Metro Emergency Services Board

Mark Maloney, City of Shoreview, Metro Cities

Matt Koukol, Ramsey County Ron Wencl, US Geological Survey

Pete Henschel, Carver County

Matt Baker, Metropolitan Airports Commission

Guests:

Chris Cialek, MnGeo

Jon Hoekenga, Metropolitan Council Will Craig, University of Minnesota

John Baer, Washington County

Tanya Mayer, Metropolitan Council Chad Martini, Stearns County Dan Sward, University of Minnesota

Members Absent

Gary Swenson, Hennepin County

Ben Verbick, LOGIS Erik Dahl, EQB (Chair)

Ben Butzow, MnDOT

Jeff Matson, CURA/University of Minnesota

Len Kne, University of Minnesota Curt Carlson, Northstar MLS Hal Watson, MnDNR

Francis Harvey, University of Minnesota

Staff:

Geoff Maas, MetroGIS Coordinator

Item 1) Call to Order:

Vice Chair Brandt called the meeting to order at 1:08 pm

Item 2) Approval of Meeting Agenda

Motion to approve: Kotz; Second: Bitner

Item 3) Approval of Meeting Minutes from September 24 meeting

Motion to approve: Maloney; Second: Brandt

Item 4) 2016 Aerial Imagery Buy-Up Presentation

Chris Cialek (MnGeo) provided an overview of the previous inter-agency imagery collect and an overview of the upcoming proposed project in spring of 2016.

Cialek: There are 2 related efforts underway for imagery. First, we are starting the process to implement a state Master Services Contract (MSC) for aerial imagery and related products that would be in place for about 4-5 years. This entails a broad set of RFP specifications, with a not-to-exceed amount provided by vendors. We would then pre-approve a set of imagery vendors for those products. The

state and other organizations could then use that Master Services Contract to request bids, by implementing work orders, for specific imagery projects over the 4-5 years from those pre-approved vendors, awarding it to the vendor bid of best value. In addition, all imagery is owned by the purchaser and the state, and will be made publicly available.

We plan to use this MSC to issue the first work order for the spring 2016 imagery needed by the Metropolitan Council. We are currently securing the purchase of 1' resolution, 4-band, aerial imagery for the 7-county metropolitan area. We are interested in working with MnGeo to offer the option to interested organizations to leverage that project for buy-up opportunities to 6" or 3-4" if desired. We anticipate that the cost difference between what the Council will pay for 1' resolution and the buy-up would be paid by the requesting organization, which could result in an overall project savings in comparison to a separate contract.

We have just started defining the RFP for the Master Services Contract. This will include 4-band aerial imagery between 3" and 2 ft. and likely include additional products of imagery-based elevation data, stereo and planimetrics. At this time, we do not plan to include LiDAR or oblique in the MSC. We do want input from other organizations, however, about what derivative products are important to include in the MSC.

The broad timeline is included in the PowerPoint. Between now and May, we want to gather input from organizations who have an interest in using this MSC/A contract to assist with defining the RFP requirements. We also would like to hear from you about concerns, needs or ideas about this project; both the MSC and the 2016 imagery project. Tanya Mayer is currently the point of contact for this effort. The small work group (Chris Cialek, Steve Kloiber, Mark Kotz, Geoff Maas and Tanya Mayer) will be meeting frequently over the next few months and we expect to actively engage counties for input in to the MSC RFP.

Comments and questions from the group:

Question: M. Koukol: Is pricing in the MSC set for 4-5 years?

Answer: C. Cialek: No, we are only asking for a not-to-exceed price set in the MSC and each project will request bids from the pre-approved vendors, and the best-value bid will be selected.

Question: H. Busch: Would a municipality be eligible to use this process without partnering with other entities (i.e. the county)?

Answer: C. Cialek: Yes, it is possible, but it may not be the most cost effective strategy.

Comment: D. Ross: Work Orders off of MSCs are much quicker/shorter turn-around. Organizations can buy individually off the MSC or participate in a larger project opportunity. It provides flexibility and buying power.

Comment: R. Knippel: Keep in mind that in a project, all interested partners could exceed the capacity of one vendor.

Question: J. Fritz: What are the derived products being considered?

Answer: Imagery-based elevation, planimetrics, and stereo. We want to keep the extra products limited but want input in to what's important for potential users of the MSC. At this time, we don't see a value to adding LiDAR or Obliques to this MSC.

Question: R. Knippel: What's the structure of buy-ups?

Answer: M. Kotz: It will be different for each project. For 2016, we are proposing (and working to secure) funding a 1' resolution, 4-band, spring leaf-off, aerial imagery for the 7-county metropolitan area. County-partners would pay the difference to buy-up to 6" (or other), which is the same model used in the recent SAIP.

Comment: R. Knippel: Be sure to consider how JPA's will work for each project. Maybe there's a way to pre-negotiate cost-sharing model?

Comment: N. Read: MnGeo will be acting as administrator of the contracts, managing the legal, QC and post to image server, correct? (yes); This saves others time and money to not have to do it themselves.

Coordinator's note: Chris Cialek's presentation is provided as an appendix to this document.

Agenda Item 5) Lightning Round

Geoff Maas (MetroGIS Coordinator): Welcome to our newest member Carrie Magnuson, the board of the Metro Chapter of the Minnesota Association of Watershed Districts has appointed her to be their representative to the Committee. Also, welcome to our guests today. Chad from Stearns County, Will is Craig is here and Dan Sward from the University of Minnesota. I always have my ear to the ground to try to find topics and speakers for the group. Will (Craig) turned me on the writing of Professor Earl Epstein who co-authored a book 'Modernizing American Land Records', my sense is he'd be a good fit to speak to this group if you are interested (group indicated their approval). OK, with your consent I will work to bring him in to our next meeting. Also a reminder, please feel free to let me know if there things you want on the agenda at future meetings.

Mark Maloney (City of Shoreview): Nothing really new to report, but we continue to be engaged on water issues with other local governments, the MetCouncil and state agencies in the north-east metro. The emphasis is on groundwater topics and their connection to water sensitive resources and long term water sustainability. We need to continually acknowledge and work with the fact that there are not the common datasets that we need at present. The City of Shoreview is also dealing with the issue of railroad quiet zones.

Brad Henry (University of Minnesota) I have been very involved with the MN2050 group, as I have mentioned in the past, we have a number of videos available that we produced with TPT to explain to the public the importance of our infrastructure, more recently we've been exploring how to message the importance of our rail and port infrastructure in addition to the usual categories of water, sewer, roads and so on. MN2050 will be conducting its 'State of the Infrastructure' survey reaching out to city, county and other governments. Purpose is that inform the public and elected officials of the magnitude of our infrastructural needs and to support funding and to get the professional practicing community to help implement best practices; a recurring theme is that most folks are reasonably aware of the surface infrastructure by we don't fully understand or appreciate the subsurface features.

Eric Menze (Resource Data, Inc): We are engaged in a lot of work with ArcFM, we are seeing a larger demand for and investment in ArcFM with many of our clients, and we are providing training to meet this demand. Please contact me if you want more information on it.

Sally Wakefield (SharedGeo/Non-Profit): SharedGeo is strongly advocating for the use and deployment of the U. S. National Grid (USNG) for emergency response; I'll mention that there are some DNR grants available for helping you implement USNG; adding signs to areas, trails; grant window is open now, closing in March.

Dan Ross (MnGeo): We're focusing on our project list, which special emphasis in the near term on the NextGen911. The 'machine' of NextGen911 is starting to move and we've got a new project manager Adam Eiten (sp?) coming on board to focus on the 911 piece. We are planning a survey to the PSAPs and we anticipate significant movement in the next 18 months on the project. Also, we are continuing work on statewide standards for parcels, centerlines and address points;

Chad Martini (Stearns County): Glad to have the invitation and the opportunity to come down and visit the group again.

Gordy Chinander (MESB): We are very much looking forward to working with Adam Eiten at MnGeo, we've got a good relationship going with him already, he's been connected with Intrado and GeoComm; also, we can get him up to speed with the progress of the MRCC (metro centerlines).

John Slusarczyk (Anoka County): No updates from Anoka County.

Will Craig (University of Minnesota): I am sitting in for Jeff Matson today who had to teach a class. I don't need to remind this group that the 'open data' is a pretty major step; URISA has announced their ESIG award application period for 2015, MetroGIS got that award in 2002 for its street centerlines contract and user-licensing efforts, I believe it is worth pursuing some national and international attention for your recent work in opening up the data. Any award coming in would be shared with the counties and MetroGIS together. Another award than the ESIG would be the Governor's Commendation Award, MetroGIS could run something through MnGeo to the governor's office. I am just planting a seed here today. The open data is really a big step and I think we take the opportunity to celebrate it.

Randy Knippel (Dakota County): I'd like to remind the group that the County Managers meet monthly county data producer work group in MetroGIS, meet monthly, virtually, and we include Olmsted County in our work. From our County Administrators, we have been prompted to find ways to save costs in IT and GIS falls under IT in our counties. Also, just before Christmas, I received a 'gift' of sorts, our Environmental Resources department got approval for a budget item for imagery collection on an annual basis. The funding—while not enough for the entire county all in one year—would be enough to cover a good portion of the county. Environmental Resources found they needed continually updated imagery for code enforcement and field inspections, working from imagery can save them a lot of field work, and there are solid cost savings associated with that. We will work through this in 2015, perhaps some way to tie Dakota County's needs into the proposed 2016 aerial buy up, and eventually be flying pictometry every 2 years, ortho every 3 years and see how it all plays out. By 2017, there will likely be a 'new normal' where we are able to get both ortho imagery and obliques.

John Baer (Washington County): I'm from the Surveyor's office in Washington County; I'm here to hear about the aerial imagery discussion.

Ron Wencl (USGS): We are engaged in a national hydrography requirement and benefits study, this is at the national scale, we are working with NRCS (Nat'l Resource Conservation Service). The project is modeled similar to the NEA study for elevation which led to the 3DEP (elevation data) program. Essentially it's the same thing for surface water and watersheds. We are gathering requirements for models and the characteristics we want to represent. The federal agency survey has been done, and we've got approval for another 350 respondents, that works out to be an average of seven (7) per state, Besides the requirements gathering there is a desire to quantify the benefits of the operations, understand the customer serve angle and the greater societal benefits; ideally with dollar values associated with each of these. y have dollar values. We will be working with Dan [Ross, State GIO] and Mark Olson (PCA) and looking for 6-8 participants across the state. The survey should be on line in February.

Carrie Magnuson (Ramsey Washington Metro Watershed District): Glad to be joining the group, no updates on our agency.

Pete Henschel (Carver County): No updates from Carver County.

Jim Fritz (Xcel Energy): I'm here to represent the utility perspective and I am very interested in learning about the upcoming centerlines initiative for the metro and state.

Hal Busch (City of Bloomington): At the City [of Bloomington] we remain in transition to ESRI from the SmallWorld platform.

Jon Hoekenga (Metropolitan Council): Here to contribute to the discussion on the address points project later in the agenda.

Matt Koukol (Ramsey County): Relative to this group, I've been working on the technical side of the Metro Centerlines, we'll talk about that later in the agenda and we at work with Washington County on the organics recycling program.

Dan Sward (University of Minnesota): I'm with the University's facility management department and just here as an observer today.

Nancy Read (Metro Mosquito Control Board): Lots of folks are working on mobile apps, and we are examining the 'bring your own device' policy at MMCD, do any of your agencies have one or are working on one? Randy Knippel, Dakota County has one that has been about a year and half in the making.

David Bitner (db Spatial): I want to let the group know that this years FOSS4G conference will be taking place in San Francisco this year (https://2015.foss4g-na.org/) and that a MapTime group (MapTime MSP) has started up in the Twin Cities. (http://www.meetup.com/MaptimeMSP/events/218617100/)

Mark Kotz (Metropolitan Council): At the Council we are seeing a steadily increasing demand for mobile apps, especially inspection apps for the field. Matt McGuire will be presenting at the TAT meeting (Feb 3) on some ideas for sharing and making available the best imagery for mobile apps;

David Brandt (Washington County): We are presently working with boundary annexation survey working closely with our surveyors. We are also working with our environmental services staff for creating damage assessment tools, and as Matt mentioned, we are wrapping organic recycling project in

we have wrapped our portion up and handed to Ramsey County at this point. We will be getting a demo in the coming weeks of the new CAD/E911 dataset as well.

Item 7) Work Plan and Budget for 2015

2015 Work Plan: Coordinator Maas refreshed the group on their work plan prioritization exercise from the last meeting in September 2014. At that meeting the group reviewed the results of the survey and 'weighted' the various projects and proposals for activity in the 2015 work cycle.

Work plan priorities identified were as follows:

Project or Initiative	Work on in 2015	Committee Ranking	Priority Score
Address Points Aggregation	Yes	1	462
Metro Regional Centerlines Collaborative	Yes	2	430
Free and Open Public Geospatial Data	Yes	3	429
Geospatial Commons (MetroGIS Support)	Yes	4	387
Statewide Centerlines Initiative (MetroGIS Support)	Yes	5	333
2016 Aerial Imagery Collection Coordination	Yes	6	324
Address Points Editor 3.0 (Enhancements)	Yes	7	308
Dashboard Application	Maybe	8	252
Public/Private Data Sharing	Inactive	9	174
Regional Stormwater Dataset (Research only)	Yes	10	155
Increased Sharing Beyond the Metro	No	11	108
Increased Frequency of Parcel Data Updates	No	12	69
Improvements to MetroGIS Geocoder	No	13	48
Creation of Regional Basemap Services	No	14	46
Development of Building Footprint Dataset	No	15	24
Development of Impervious Surface Dataset	No	16	22
Follow-on Quantifying Public Value (QPV)	No	17	22

The work plan items listed reflect both the <u>projects</u> and their <u>order of priority</u> for MetroGIS participants and staff to apply effort to. Additional efforts to be undertaken by staff and participants in 2015 that are not formally structured projects include:

- Development of a Draft Memorandum of Agreement document between the Seven
 Metropolitan Counties and the Metropolitan Council to replace the existing Legal Agreement
 (which will sunset on December 31, 2015) [Initial draft to be prepared by Geoff Maas with
 significant input, revision and contribution by the Seven County GIS Managers]
- Revision of the MetroGIS Operational Guidelines and Procedures to more accurately reflect the
 practice and operation of the collaborative; [Draft revisions will be prepared by Geoff Maas for
 the review and acceptance of the Coordinating Committee, with anticipated review and approval
 by the Policy Board on April 30, 2015]

Application for a Governors' Commendation Award in 2015 and URISA ESIG Award in 2015;
 [volunteers to help prepare the award include Will Craig, David Bitner, Sally Wakefield and Geoff Maas; could be considered a part of the Free and Open Data Initiative (#3 on work plan)]

2015 MetroGIS Budget: Maas presented the expenditures from 2014 and the available budget funds for 2015 with the known and anticipated expenses listed.

MetroGIS 2014 Expenditures and 2015 Funds Available

2015 Rank	Project/Expense	MetroGIS 2014 \$	MetroGIS 2015 \$
	Regional Parcel Dataset Legal Agreement Payment	28,000.00	28,000.00
	New MetroGIS Website	46,235.50	(Not Applicable in 2015)
1	Address Points Aggregation	0.00	
2	Metro Regional Centerlines Collaborative	0.00	
3	Free and Open Public Geospatial Data	0.00	
4	Geospatial Commons (MetroGIS Support)	14,000.00	
5	Statewide Centerlines Initiative (MetroGIS Support)	0.00	
6	2016 Aerial Imagery Collection Coordination	(Not Applicable in 2014)	
7	Address Points Editor 2.0 (Enhancements)	7,160.00	(Not Applicable in 2015)
7	Address Points Editor 3.0 (Enhancements)	16,400.00	5,680.00
8	Dashboard Application (On Hold)	0.00	
9	Public-Private Data Sharing (On Hold)	0.00	
10	Regional Stormwater Dataset (Research Only)	0.00	
	Miscellaneous Maintenance Expenses*	2,060.27	2,000.00
	Spent or Committed	113,855.00	35,680.00
	Remaining	0.00	50,320.00

*Miscellaneous Expenses Breakdown	2014	2015
Software Purchases & Kentico CMS Annual License	1389.00	
Meeting Refreshments	561.28	
Web Domain & Service Mark renewals	78.00	
Printing, Shipping & Misc. Materials	0.00	
Books & Reference Materials Purchase	31.99	

Based on known and anticipated expenses in 2015 for MetroGIS, a remaining balance of 50,320.00 is available for project and activity work.

Committee members deferred assigning priorities for the available budget funds until the existing Project Updates were presented. Final decision on adoption of the work plan and assignment of budget funds can be found on **page X.**

Item 8) Current Work Plan Updates

At each Coordinating Committee meeting, updates on the current projects are provided by staff and participants from the stakeholder agencies. Slides found at the end of this document provide additional context and detail to support the summary notes.

8a) Address Point Aggregation

Maas and Jon Hoekenga (Metropolitan Council) described the present disposition of progress of address point aggregation. Currently, address points in the MetroGIS standard are available in the DataFinder for Dakota, Carver and Ramsey Counties. While an excellent and useful resources, the address points collected and aggregated to date are not yet fully within the desired description of the original project vision.

At present, the metro address point dataset contains a mix of three major point types:

- Authoritatively-sourced points (Created by the address authority, showing the correct address)
- Quasi-address points (Containing some but not all of the needed address data)
- Parcel centroid (Containing a local situs address)

Randy Knippel indicated that there would continue to be a mix of data coming in as described by. He cited the example that at present, six of the twelve cities in Dakota County are using the Address Editor tool and the remaining cities are not yet using it.

Hoekenga said the next steps in the process would be to reconvene the MetroGIS Addressing Work Group to fully discuss and work toward resolving the issues and specifically, to refine the data domains so end users know what they are getting and use the data with confidence.

8b) Free + Open Data

Maas gave a brief overview of recent open data developments since the last meeting, including:

- Clay County adopting a formal open data policy on October 28, 2014 (using similar language to the Metro Counties adopted policies);
- Washington County adopting a free and open data policy on November 18, 2014;
- Stearns County making their data freely available in December 2014;
- Sherburne County removing the fee for access to their data as of January 2015;

Maas also indicated that he had been contacted by the Borchert Library at the University of Minnesota. Staff at the library expressed their interest in tracking and developing a web map application to display the status of free and open data by county in the state. Maas expressed his gratitude for this development as his efforts to track open data in the state have been in good faith, but ultimately *ad hoc*; being primarily based upon intermittent contact with data producers in Greater Minnesota.

Finally, Maas indicated that there has been interest in MetroGIS' work from elsewhere in the United States and Canada. Maas was approached by Debra Kelloway of the York Info Partnership from York Regional Municipality in Ontario, Canada to present a webinar on the collaboratives work on the open data issue; this occurred on December 4, 2014 for the York Info Partnership Coordinating Committee.

Randy Knippel, the Chair of the MetroGIS Data Producers Work Group and Maas were contacted via email in January 2015 by the Louisville-Jefferson County Information Consortium in Louisville, Kentucky for the potential for presenting to them on the open data issue.

Next steps on the free and open data initiative include:

- Work with Scott County staff and leadership in 2015;
- Continue to respond to requests for info & assistance on the topic as needed.;
- Conduct additional research as needed and directed by the Coordinating Committee;
- Report to the MetroGIS Policy Board at the April 30, 2015 annual meeting on:
 - How the data is being used;
 - How it is benefiting the user community;
 - Other relevant updates as they are germane to the group;

8c) Geospatial Commons

Dan Ross and Chris Cialek provided a summary update on the Geospatial Commons development to date. This included:

- Continued successful migration of all significant state geospatial resources currently provided in the MNDNR Data Deli, Minnesota Geographic Data Clearinghouse, MetroGIS DataFinder and other independent state agencies into the Commons architecture;
- Published resources accessible through the Commons has reached nearly 200;
- Participation of remaining state agencies and external partners will be pursued beginning in March 2015;

Ross encouraged the Committee members to visit the Commons site and consider hosting their agencies data within it.

8d) Address Point Editor Tool 3.0

Tanya Mayer (Metropolitan Council) provided a brief update on the status of version 3.0 of the Editor. Mayer indicated that the vendor (North Point Geographics in Duluth) is on schedule for final delivery of Version 3.0 of the tool by late February/early March and that three participating metro counties (Carver, Dakota and Hennepin) are testing the tool before its release.

Added functionality to be available in Version 3.0 of the tool includes:

- Support Address Change Report and Email Notices
- Add Functionality to 'Add New Points' Tool
- Add Functionality to page-thru and scroll item of multi-selection points
- Modify interface for larger comments field and scrollable pop-out field
- Support checks for duplicate addresses
- Add a tool to calculate a hypothetical address
- Organization and management of code;

8e.1) Statewide Centerline Project

Dan Ross provided a brief update on the project status. MnGeo has stood up an instance of the ESRI Roads and Highways modules and is engaged in efforts to conflate and work with non-state agency/locally produced data, the NextGen911 content will be a significant area of focus as well as capitalizing on the findings and progress of the metro centerlines initiative as they become available.

8e.2) Metro Regional Centerlines Collaborative

Maas provided a brief recap and update on the project and indicated that the data model document, supporting materials and sample dataset are ready for publication and review by the stakeholders. Review of the sample and documentation by the stakeholder community will take place through the month of February with a final report on their comments to be provided to the Committee at its March meeting and further action suggested by the Core and Design Teams of the project.

8f) Stormwater Initiative Update

Maas indicated that he has been setting up interviews with agencies that have expressed interest as either a stakeholder or data consumer of a potential standardized dataset.

Agencies interviewed so far include:

- Metropolitan Mosquito Control District
- University of Minnesota Ecology Department
- Ramsey Washington Metro Watershed District
- Metropolitan Council Environmental Services Department
- City of Shoreview
- St. Olaf College
- USGS Water Science Center
- Capitol Region Watershed District
- Upper Mississippi River Basin Association
- Mississippi Nat'l River and Recreation Area (Nat'l Park Service)
- City of St. Paul
- Ramsey County Department of Public Works

Scheduled for interviews in February

- Minnesota Department of Health (Feb 2)
- City of Minneapolis (Feb 4)

A summary document of the business cases of interested agencies will be on offer sometime in spring 2015 with summary presentations to both the Coordinating Committee and Policy Board as well.

8g) Sharing Beyond the Metro

Project is on hold with no current or planned action, save for the indirect work of stakeholder input from the Metro Centerlines project and the Free and Open data work.

8h) Private/Public Data Sharing

Was identified in the group's project scoring exercise but lacks a champion, owner, work team, etc. so remains functionally 'on hold'.

9) Revised Operational Guidelines and Procedures Document

Maas described the need for assembling the various edits and modifications to bring the document 'up to speed' and to match the actual practice and activities of MetroGIS. Edits and revisions took place in 2013 by various members of the MetroGIS community and need to be definitively organized for approval at the upcoming Coordinating Committee Meeting on March 26 and the upcoming Annual Policy Board meeting on April 30, 2015. Maas has assumed responsibility to assemble and publish this document for the review of the membership and board members.

10) Transition from Legal Agreement to Memorandum of Agreement Document

With the existing Legal Agreement between the Seven Metropolitan Counties and the Metropolitan Council set to terminate on December 31, 2015, it was suggested to—and approved by—the Policy Board that a new document, in the vein of a Memorandum of Agreement be drawn up in its place to highlight and emphasize the continued partnership of the Counties and Council in working together to share data, develop shared solutions, reduce costs and collaborate. Maas has assumed responsibility to draft an initial document for review and revision by the members of the Seven Metro County GIS Managers in February. The document will be reviewed at the March 26 Coordinating Committee meeting and offered to the Policy Board for their support and approval on April 30.

11) Data Standardization Discussion

Maas observed this issue underlies many of the projects presently in play at both the regional and state levels. It is well-acknowledged that regional and state agencies have a consistent need for locally produced address, parcel, centerline and other data and a balanced approach to solving these needs is warranted. Maas cited the example of the County Well Index data, where the Minnesota Department of Health and the Minnesota Geological Survey have developed a collaborative solution that meets both agencies needs for a reliable, consistent and useful dataset available to a larger geospatial consumer audience. He further cited the need for regional and state agencies to clearly document their business cases and to find solutions and resources that facilitate and ease the process for local data producers to provide the data without ever increasing burdens of work, responding to mandates and requests.

Craig indicated that this work toward standardization could be added to the Work Plan in 2015 for additional effort and analysis and, that real consideration should be made for standardization outside of Minnesota as well with neighboring states. He reminded the group that NSGIC remained positioned to raise the standardization to a national level of discussion. Kotz and Maas indicated that this work was part-and-parcel of the existing initiatives (Address points, road centerlines, parcels, etc.) and need not be its own separate project at this time for progress to be made.

The group engaged in an informal discussion of the various talking points around standardization:

Kotz intimated that we (MetroGIS participants collectively and our representative agencies) will be a part of these discussions as long as we continue to work on data development and data standards.

Knippel reminded the group that county governments have, and look to continue, to make the data their data freely available, however, County staff will still need to primarily answer to their own directors and business needs.

Funding or other assistance in-kind from regional and state interests are an important part of the standardization discussion and will help county staff to leverage interest and support from their leadership.

Revisiting the Work Plan:

Maas reminded the group that the Work Plan needed to be approved, or tabled for further review and discussion at the meeting. The group agreed that the budget could remain uncommitted and the Committee could approve the work plan contents without the commitment of the budget to the project list. Discussion and final approval of the budget can be conducted at the March (26th) meeting.

Nancy Read suggested that Maas send around the budget before the next meeting with staff recommendations on what to do with the funds.

The decision to pursue available awards was folded in under the Free and Open Data Work Project (#3) with S. Wakefield, D. Bitner and W. Craig volunteering to assist G. Maas with data collection and award applications.

Motion to approve the 2015 Work Plan:

Motion to approve: Kotz; second: Wakefield; unanimous support, motion carried.

12) Next Meeting

The next meeting will be held on Thursday, March 26, 2015

13) Adjournment

Proxy Vice Chair Mark Maloney adjourned the meeting at 3:30 pm.



Coordinating Committee Meeting: Thursday, January 22, 2015

MetroGIS*



A Proposal for a Metro Aerial Imagery Partnership in 2016

January 22, 2015
MetroGIS Coordinating Committee Meeting

Mark Kotz, Tanya Mayer, Geoff Maas Metropolitan Council of the Twin Cities Chris Cialek, Steve Kloiber MN.IT Services @ Central

AGENDA

- Wrap-up: Current statewide imagery project
- Proposal: A new, flexible statewide multi-year imagery services contract
- Phase 1: Implementing a Metro imagery buy in 2016 with partnership options
- Important dates (estimated)
- Questions/Comments

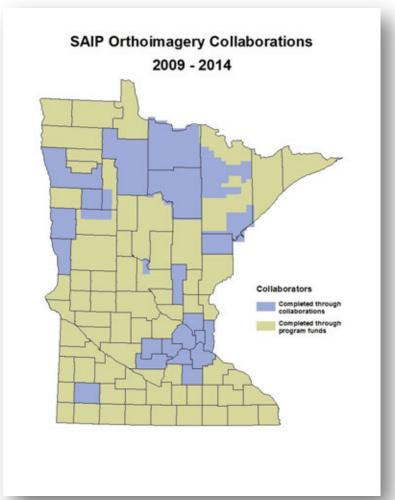
Spring Aerial Imagery Project 2009-2014

SAIP

- 6-year project
- 4-band & stereo imagery
- 0.5-meter resolution
- Funded: ENRTF at \$1.1-million
- Purpose: Update Nat'nl Wetland Inventory
- Strategy: individual, annual contracts

Partnerships Offered

- To counties, tribes, federal agencies
- 22 partnerships developed
- Most bought up from 0.5-meter to 1-foot
- Over an area representing 33% of MN
- Total project budget increase: ~\$1-million





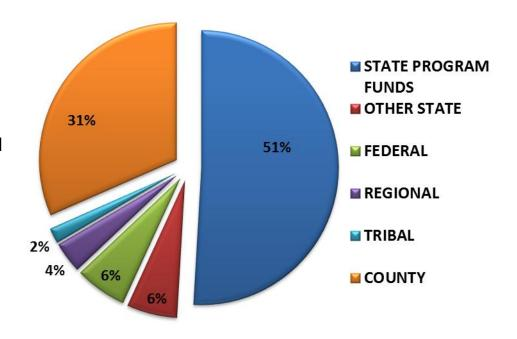
Spring Aerial Imagery Project 2009-2015

Roles

- DNR: Primary customer, funding source, ID technical specs
- MnGeo: project/contract mgmt;
 liaison with partners; imagery QC;
 assessed 5% fee for these services
- MnDOT: Tech specialists; positional accuracy assessment
- Counties, Tribes, Feds: partners engaged through JPAs and POs; involvement varied

Future

- Project ending in first quarter 2015
- Interest in continuing partnership program, but no dedicated state \$\$*
- State would dedicate resources to develop and execute a new contract





Master Services Contract (MSC)

CONTRACT

- Identify specifications for a set of products and/or services
- Pre-approve a number of qualified vendors
- Contract in force for multiple years
- When products are desired, they are pooled and a work order is prepared
- Vendor responses evaluated; best value selected
- As new needs arise new work orders can be issued over the life of the contract
- For this contract, the primary product would be imagery:
 - 4-band; Resolution from 3 or 4-inch to ½-meter; public





2016 Imagery

- Met Council is in the process of securing funding
 - 1-foot imagery
 - 7-county Metro
- If a MSC is in place, there is an opportunity for partners to buy up
 - Additional partnerships would increase leverage, decrease costs

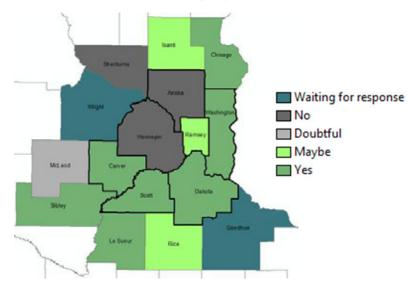


Imagery Survey

- Last fall Met Council led effort to survey 7 metro and 9 collar counties to gauge level of interest:
 - Do you intend to contract for imagery in spring 2016?
 - Are you generally interested in cost-sharing opportunities?



2016 Imagery Plans



14 Counties Responded

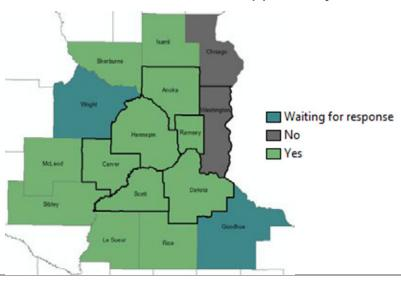
Imagery Plans

Yes: 4 metro 3 collar

Maybe: 1 2

No/Doubtful 2 2

Interest in Cost Share Opportunity



Cost Share Interest

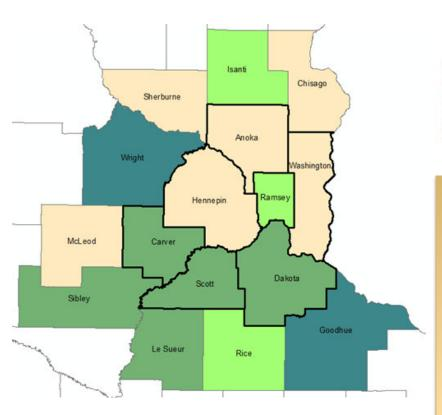
Yes: 6 metro 6 collar

No: 1 1



Imagery Survey

2016 Imagery Plans and Cost Share Interest



- No Cost Share Interest and/or No 2016 Imagery Plans
- Waiting for response
- Cost Share Interest and 2016 Imagery Plans
- Cost Share Interest and Possible 2016 Imagery Plans

Additional Responses

- Primary resolution: 6-inch
- Spring, leaf-off
- Other related products to consider:
 - Stereo
 - Elevation data from stereo
 - Planimetrics



Pricing

- Impossible to project with certainty over the course of the next 5 years
- From past experience: Over SAIP project life cycle (2009 – 2014):
 - Cost of imagery fell by almost 43%
 - Primary experience: ½-meter and 1-foot imagery
- Some clues elsewhere: 2013 price list sample from Missouri (handout)



Sample Timeline

	STEP	TARGET START	TARGET FINISH
1	Engage potential Metro County partners	09/2014	01/2015
2	Develop Master Services Contract RFP	01/2015	05/2015
3	Issue RFP, receive & evaluate proposals	06/2015	07/2015
4	Select vendors & execute MSC		07/2015
5	Develop JPAs/contracts/P.O.s with partners	07/2015	12/2015
6	Prepare work order	11/2015	11/2015
7	Acquire data	04/2016	06/2016
8	Process data	05/2016	09/2016
9	QC and accept data	08/2016	12/2016
10	Close out annual project		12/2016
11	Repeat steps 5 -10 if MSC is executed		
12	Multi-year contract close down		12/2020







Summary

- This effort is a work in progress
 - We would like your reactions and ideas
- Target Goals:
 - Option for future acquisitions through 2020
 - Contract executed...... July 2015
 - Metro flight...... Spring 2016
 - Acquisition defined...... November 2015
- Questions/Comments: tanya.mayer@metc.state.mn.us





Agenda Item 5: Lightning Round

MetroGIS**



Agenda Item 6:

Policy Board Update

Last Convened on October 23, 2014

Updates at last meeting:

- Northstar MLS (Curt Carlson)
- US National Grid (Randy Knippel)
- General Fund Allocation for Geospatial Projects (Dan Ross)
- MetroGIS Project Updates (Stakeholders & Staff)

Policy Board Changes:

- New Scott County representative: Michael Beard (Dist. 3)
- Annual Policy Board Meeting (Final week in April)
- Legal Agreement to Memorandum of Agreement

Next Meeting (2015 Annual Meeting)

Thursday, April 30, 2014, 7 pm



Agenda Item 7: 2015 Work Plan

Sep 2014: Prioritized existing and potential projects

2015 Project or Initiative	Work on in 2015	Ranking	Priority Score
Address Points Aggregation	Yes	1	462
Metro Regional Centerlines Collaborative	Yes	2	430
Free and Open Data Initiative	Yes	3	429
Geospatial Commons (Support)	Yes	4	387
Statewide Centerlines Initiative (Support)	Yes	5	333
2016 Imagery Collection Coordination	Yes	6	324
Address Points Editor 3.0 (Enhancements)	Yes	7	308
Dashboard Application	Maybe	8	252
Public/Private Data Sharing	Presently Inactive	9	174
Regional Stormwater Dataset (Research)	Yes	10	155



2015 Budget [\$86,000] [\$50,320 available]

2015 Rank	Project/Expense	MetroGIS 2014 \$86,000 + Carry Over	MetroGIS 2015 \$ \$86,000
	Regional Parcel Dataset Legal Agreement Payment	28,000.00	28,000.00
	New MetroGIS Website	46,235.50	(NA in 2015)
1	Address Points Aggregation	(NA in 2014)	
2	Metro Regional Centerlines Collaborative	(NA in 2014)	
3	Free and Open Public Geospatial Data	0.00	
4	Geospatial Commons (MetroGIS Support)	14,000.00* [+\$14,000]	
5	Statewide Centerlines Initiative (MetroGIS Support)	0.00	
6	2016 Aerial Imagery Collection Coordination	(NA in 2014)	
7	Address Points Editor 2.0 (Enhancements)	7,160.00	(NA in 2015)
7	Address Points Editor 3.0 (Enhancements)	16,400.00	5,680.00
8	Dashboard Application (On Hold)	0.00	
9	Public-Private Data Sharing (On Hold)	0.00	
10	Regional Stormwater Dataset (Research Only)	0.00	
	Miscellaneous Maintenance Expenses	2,060.27	2,000.00
	Spent or Committed	113,855.00**	35,680.00
	Remaining	0.00	50,320.00

^{*}An additional \$14,000 from the MetCouncil IS Dept Budget was added to the Commons;

^{**}This sum includes carry over (un-used) funding from 2013 MetroGIS budget;



Agenda Item 8: Brief Project Updates



8a: Address Point Aggregation

Original Address Point Dataset Goal:

Authoritative Address Points

Created by Address Authority (§412.221, Subd 18)

Assisted-aggregated-augmented by County government (§403.02)

Actual Data Coming In:

Represents a mix of

Authoritative Address Points and Parcel Centroids;



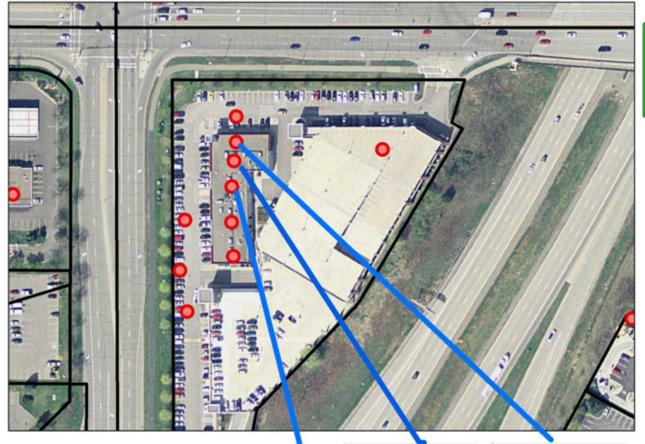


Full Address Point Example

Multiple points representing all addresses on the parcel;

Unit number listed for each point;

Each point contains a complete unique address;



Full Address Point Example

Multiple points representing all addresses on the parcel;

Unit number listed for each point;

Each point contains a complete unique address;

Field	Value
ANUMBER	3450
ST_PRE_MOD	
ST_PRE_DIR	
ST_PRE_TYP	
ST_NAME	PILOT KNOB
ST_POS_TYP	ROAD
ST_POS_DIR	
ST POS MOD	
SUB_TYPE1	UNIT
SUB_ID1	104
MUNI_NAME	EAGAN
STATE_CODE	MIN
ZIP	55122
ZIP4	3830
RESIDENCE	UNKNOWN
MAILABLE	YES
POSI_ACCU	1

Field	Value
ANUMBER	3450
ST_PRE_MOD	
ST_PRE_DIR	
ST_PRE_TYP	
ST_NAME	PILOT KNOB
ST_POS_TYP	ROAD
ST_POS_DIR	
ST POS MOD	
SUB_TYPE1	UNIT
SUB_ID1	103
MUNI_NAME	EAGAN
STATE_CODE	MIN
ZIP	55122
ZIP4	3830
RESIDENCE	UNKNOWN
MAILABLE	YES
POSI_ACCU	1

ST_PRE_MOD	
ST_PRE_DIR	
ST_PRE_TYP	
ST_NAME	PILOT KNOB
ST_POS_TYP	ROAD
ST_POS_DIR	
ST POS MOD	
SUB_TYPE1	UNIT
SUB_ID1	102
MUNI_NAME	EAGAN
STATE_CODE	MN
ZIP	55122
ZIP4	3830
RESIDENCE	UNKNOWN
MAILABLE	YES
POSI ACCU	1

Value

Field





Quasi-Address Point Example

Four (4) points representing twelve (12) businesses

Building number is listed;

No unit information listed;



ST_POS_DIR

SUB_TYPE1
SUB_ID1

ZIP4

RESIDENCE

POSI_ACCU

MAILABLE

MUNI_NAME EAGAN

55123

1064

UNKNOWN

STATE_CODE MN

ST_POS_DIR

ST POS MOD SUB TYPE1

MUNI_NAME

RESIDENCE

POSI_ACCU 1

MAILABLE

STATE_CODE MIN

EAGAN

55123

UNKNOWN

SUB_ID1

ZIP

ZIP4

Quasi-Address Point Example

Four (4) points representing twelve (12) businesses

Building number is listed;

No unit information listed;





Quasi-Address Point Example

Single point representing six (6) businesses;

Building number is listed;

Unit number is listed only for one (1) business;



Convene the Addressing Work Group in February;

Work through issues and ideas;

Develop/refine domains;



8b: Free + Open Data: Developments



Clay County

Adopted a 'free and open' resolution (Oct 28, 2014)



Washington County

Adopted a 'free and open' resolution (Nov 18, 2014)



Stearns County

Published their data on their website (Dec 2014)



Sherburne County

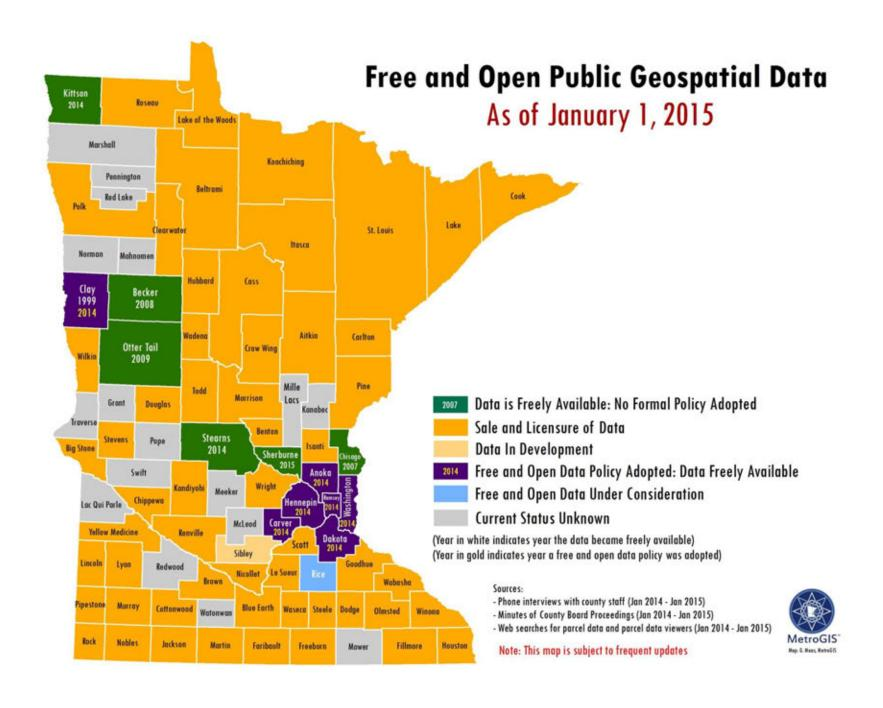
'Zeroed out' their fees for GIS Data (Jan 1, 2015)



Borchert Map Library Staff

(University of Minnesota)

Volunteered to track of county by county data availability





Free + Open

Projects >> Free + Open Data

Research

Metro County Resolutions

Greater MN Resolutions

Presentations-



About Metrodis

Set Data

How Do I Get...?

Projects

Project Translates

Work Plan + Study

Metro Conferiment

Address Point Aggregation

Address Point Aggregation

Address Point States

Teams + Governance

Why Metrodis Matters

A Affiliations

A Affiliations

A

Free and Open Data Research

The MetroGIS Data Producers Work Group and Policy Soard have been actively engaged in research, deliberation and review of the benefits of freely and openly available public geospatial data in the Seven County Metropolitan region.

The following resource materials, research and articles have been prepared and assembled over the course of 2018 in service of that discussion.

On October 28, 2018, the MetroCIS Policy Soard adopted a Resolution of Support for Free and Open Public Geospatial Data and are advancing their recommendation and supporting research to the governments in the Seven County Metropolitan region.

MetroGIS Documents and Research

Single-Page Fact Sheet on Free and Open Geospatial Data

MetroGIS: Free & Open Access to Data: Research & Reference Documents

MetroGIS Policy Board Resolution of Support for Free and Open Public Geospatial Data

Sample Resolution Resource Document for City and County Covernments

Sample Letter of Support from MetroCIS Policy Board Chair to County Board Chairs and County

Articles and Publications

NSCIC: Geospatial Data Sharing Cuidelines for Best Practices

NSGIC: This isn't Private information

NSCIC: Economic Studies for CIS Operations

Brian Timoney: The Flawed Economics of Closed Government Data

Metro County Policy Resolutions

Ramsey County, February 11, 2014

Hennepin County, February 11, 2014

Dakota County, March 25, 2014

Carver County, April 1, 2014

Anoka County, April 22, 2014

Washington County, November 18, 2014

Greater Minnesota County Resolutions

Clay County, October 28, 2014

Drecentations

Free and Open Data: History and Recap of the Issue - Randy Knippel, Dakota County

Free and Open Data: Context - Geoff Maas, MetroCIS

NSGIC Presentation (September 16, 2014) - William Johnson (CIO, New York) & Geoff Mazs (MetroCIS)



8b: Free + Open Data

Continued interest outside of Minnesota:

York Info Partnership
York Regional Municipality
Newmarket, Ontario, Canada



Louisville-Jefferson County
Information Consortium
Louisville, Kentucky





8b: Free + Open Data: Next Steps

- > Work with Scott County in 2015;
- > Respond to requests for info & assistance;
- > Conduct additional research (as needed);
- > Report to MetroGIS Policy Board on:
- How the data is being used;
- How it is benefiting the user community;

Regional Parcel Dataset

Explanation _

Metro County Portals —

Instructions —





What is the Regional Parcel Dataset?

This dataset is a compliation of tax parcel polygon and poin layers from the Seven Metropolitan Countles of Anoka, Carver, Dakota, Hennepin, Ramsey, Scott and Washington. The Seven Metropolitan Counties are assembled into a common coordinate system. No attempt has been made to edgematch or rubbersheet between countles. A standard set of attribute fields is included for each county The attributes are the same for the polygon and points layers, however, not all attributes are populated for all



Regional Parcel Dataset (Full Version): Seven County-Standarized Data-License Agreement

Required. This standardized, seven-county dataset is available at no charge to qualifying governmental and academic interests. Private, non-government and non-profit interests are ineligible to acquire the data directly, however, they can work with a qualifying interest and gain access to the data via a Third Party Agreement. The legal agreement governing this dataset remains in place until December 31, 2015, instructions to acquire this dataset are found at the bottom of this page. The metadata for this dataset can be accessed here.

Regional Parcel Dataset (License-Free Version): A 'free version' (not requiring a license agreement) of the Regional Parcel Data dataset is available, however, at present it only contains data from the counties of Ramsey, Dakota, Carver and Anoka, as these counties have granted their consent for their data to be freely available in the MetroCiS Parcel Data Standard. This data can be accessed here

ase note: In 2014, six of the Seven Metropolitan County Boards of Commissioners (Remsey, Hennepin, Dakota, Carver, Anoka and Washington) have adopted formal policy resolutions to make their public geospatial data freely available without fee or licensure to the public. Their data is available in its native electronic format from their individual county geodata portals.

Metro County Open Data Portals

The following sites provide data consumers metro county data in its native electronic format.

Anoka County Coospatial Data Carver County Geospatial Data Dakota County Geospatial Data Hennenin County Conspetial Data Ramsey County Geospatial Data Scott County Geospatial Data (Purchase Data)

Washington County Coospatial Data (Link Coming Soon)

Acquiring the Regional Parcel Dataset (Full Version

Step 1: Review the Access Constraints and Use Constraints in section one of the Regional Parcel Dataset Metadata to determine if your organization is a "qualifying governmental or academic" interest, and thus eligible for this license.

Step 2: Download the license agreement Fill it out completely, sign and date it, then submit it via U.S. Mall to the address below. Faxes or photocopies will not be accepted.

Please DO NOT complete page 10 of the license agreement unless a Third Party will be accessing the data on behalf of your organization.

Send completed license agreement to:

Metropolitan Council Attn: IS-GIS Department

890 Robert Street North

Step 8: Upon receipt of a fully-executed license agreement by Metropolitan Council IS-GIS staff, a determination will be made as to whether the applicant meets the criteria as a qualifying interest. If deemed so, the license agreement will be executed by the Metropolitan Council. A user ID and password will be forwarded to the applicant via email, authorizing access to the Regional Parcel

A photocopy of the entire executed license will be mailed to you for your records.

If a Third Party is involved, it will be the responsibility of the Public Party to provide the data and or password to their Third Party and to manage their access.

Questions regarding data licensing and access procedures, please contact: metrogis-contacts@metc.state.mn.us



Metro Regional Parcel Dataset: Full Version



- > Includes Data From All Seven Counties
- > Data in MetroGIS Parcel Standard
- > Requires **License Agreement** to Acquire
- > Available to Government/Academia
- > Agreement ends **December 31, 2015**

Metro Regional Parcel Dataset: Free Version



- > Includes Data From Four Counties
- > Data in MetroGIS Parcel Standard
- > No License Agreement Required
- > Publicly Available
- > Authorized Representative must grant permission for county's data to be included



8c: Minnesota Geospatial Commons http://gisdata.mn.gov/





The experiment...

- Build a place that users see as the place of choice to go to find, evaluate, access and follow (stay connected with) the best data to meet their needs...
- Create a place that publishers want to put their geospatial resources for others to discover;









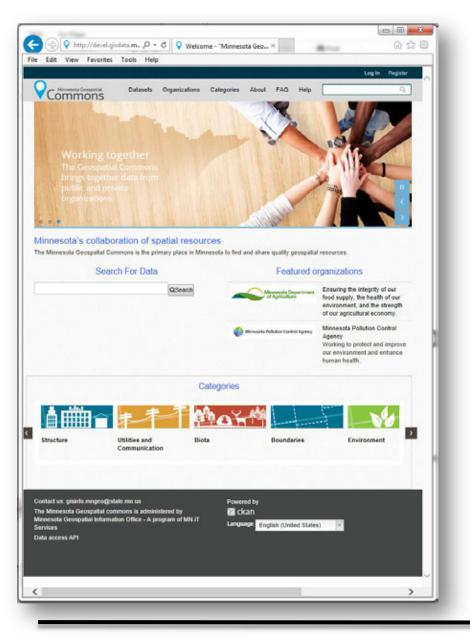












Status

- Migration of all significant state geospatial resources currently provided in the Data Deli, Minnesota Geographic Data Clearinghouse, Data Finder and other independent state agencies taking place
- Published resources accessible through the Commons has reached nearly 200
- Participation of remaining state agencies and external partners will be pursued beginning in March 2015





















8d: Address Point Editor Tool 3.0

Vendor: North Point Geographic Solutions (Duluth)

Added functionality in Version 3.0:

- Support <u>Address Change Report</u> and <u>Email Notices</u>
- Add Functionality to <u>'Add New Points'</u> Tool
- Add Functionality to <u>page-thru</u> and scroll item of multi-selection points
- Modify interface for <u>larger comments field</u> and scrollable pop-out field
- <u>Support checks</u> for duplicate addresses
- Add a tool to calculate a <u>hypothetical address</u>
- Organization and management of code;

Project Schedule:

Version 3.0 anticipated completion and available to users by Late February/Early March 2015



Agenda Item 8e: Centerline Initiatives





Agenda Item 8e.1: Statewide Centerline Initiative



Delay.....

- Set up: MnGeo instance of Esri Roads and Highways for the partners;
- Conflation of non-state data;
- Align with Metro Counties Centerlines;
- Next Generation 9-1-1 efforts;



Statewide Centerline Initiative







To develop, test, refine, publish and perpetuate a single state-wide roadway dataset that meets the needs of a diverse user community;





Agenda Item 8e.2: Metro Regional Centerlines Collaborative

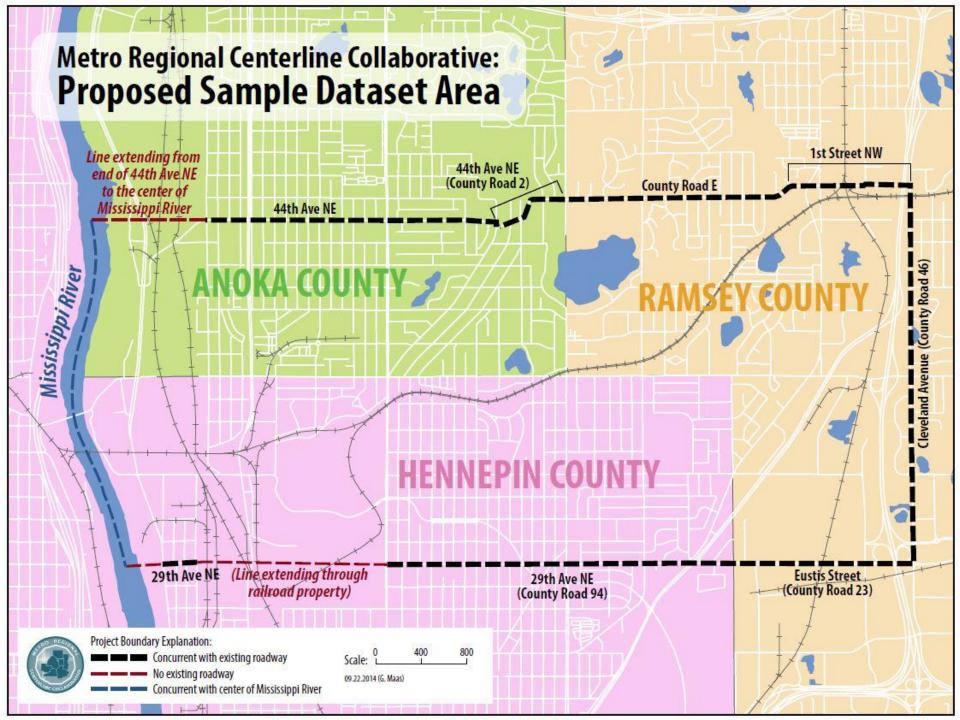


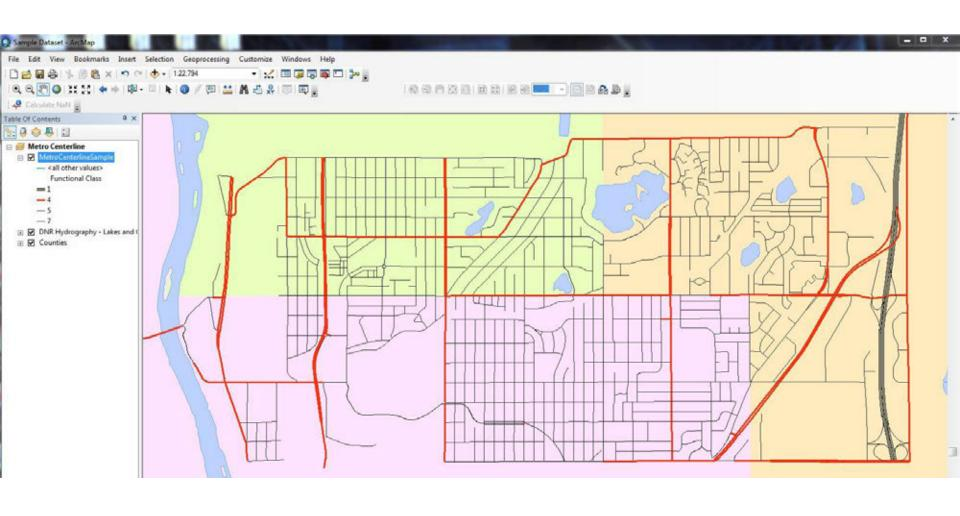


- 1) Define <u>core business needs</u> of the...
- > Seven Metropolitan Counties;
- > Metro Emergency Services Board;
- > Metropolitan Council;
- 2) Develop a <u>data model</u>
- > Finalized in November;



- 3) Develop the <u>outreach materials</u> & <u>strategy</u>
- > Finished and approved in November;
- > Ready to go;
- 4) Develop the <u>sample dataset</u> for stakeholder review
- > In progress;









Once <u>sample dataset</u> is available....

5) Begin stakeholder review period:

- <u>Statewide</u> availability of sample data;
- ~8-10 survey questions + open comments;
- Emergency services stakeholders;
- Counties and cities;
- MetroGIS stakeholders;
- Regional agencies;

6) Collection of <u>stakeholder comments</u>
Reporting back on comments to the to MRCC Core Team;
Documentation of technical issues;





7) Revision and review of data model based on <u>stakeholder</u> <u>comments</u>

8) Core Team and project team representatives to reconvene and determine next steps





Metro Regional Centerlines Collaborative

Materials to be available from MetroGIS website

Projects > **Metro Centerlines**

Download sample data (includes a disclaimer)

Documentation

Survey

Feedback

Contacts



Metro Centerlines Downloads & Survey Collaborative (MRCC) is a joint collaborative project involving the technical and managerial GIS staff We Want Your Input! from the Sound Matempolitics We are actively seeking input from the Counties (Anoka, Carver, Dakota, road data consumer community on the Hennepin, Ramsey, Scott and Washington), the sample dataset. Matempolitan Emergency Services Reard and the Metropolitan Council to develop a road centerline Please download It, test It out and data model and dataset to meet the core business needs of local governments and regional Interests. The provide feedback on its ability to meet MRCC has been in actively working since May 2014 to document core business needs among the partners Get the Data: Hennepin County staff has provided project management, coordination and continuity to Get the Documentation Download the MRCC Project Summary Docu sustained maintenance of an authoritatively (locally) sourced road centerline dataset that can be used to meet the needs of local and regional pass Over the course of 2014 Draft MRCC Local Road Data Model Document less needs of the participating thers and developed a draft data model to meet those expressed needs. Provide Feedback:

oad data solution that

meets the cousiness needs of local and regional centiles. This project represents an effort to develoand sustain this much needed geospatial of

e needs that this data model/dataset are intender

Address geocoding (the model will contain both assigned and theoretical ranges);
 Next Ceneration 911 call routing and location.

Vehicular routing:

validation;

© Emergency services dispatching;

© Support of linear referencing system use;

© Cartographic representation of road features;

Project Contacts

Geoff Maas, MetroGIS geoffrey,mass@metc.state.mn.us

Ann Houghton, Hennepin County ann.houghton@hennepin.us Design Team Lead Matt Koukol, Ramsey County matt.koukol@co.ramsey.mn.us Publications Contact Calendar

MRCC Road Data Servey

Provide Feedback on the



8f: Stormwater Project

Working Title: 'StormFlow'

Current tasks:

- > Setting up in-person **interviews** with interested stakeholders;
- > Documenting their **business cases**;

Status

- > 12 agencies interviewed so far;
- > 2 more interviews scheduled for February;

What's next:

- > Approximately 35-40 agency **interviews** total;
- > **Summary document** of the collected business cases;
- > Submit document to Coordinating Committee when complete;
- > Executive Summary/Update to Policy Board on April 30, 2015;



8f: Stormwater Project

Agencies interviewed so far...

- Metropolitan Mosquito Control District
- University of Minnesota Ecology Department
- Ramsey Washington Metro Watershed District
- Metropolitan Council Environmental Services Department
- City of Shoreview
- St. Olaf College
- USGS Water Science Center
- Capitol Region Watershed District
- Upper Mississippi River Basin Association
- Mississippi Nat'l River and Recreation Area (Nat'l Park Service)
- City of St. Paul
- Ramsey County Department of Public Works

Scheduled for interviews:

- Minnesota Department of Health (Feb 2)
- City of Minneapolis (Feb 4)





8g: Sharing Beyond the Metro

Not identified as a 2015 Work Plan priority;

Possible indirect activity with **Metro Centerlines** and **Free + Open Data**;

8h: Private/Public Data Sharing

- Identified as a 2015 Work Plan priority;
- Needs some 'shape' open to ideas;



9: Guidelines + Procedures Revisions

<u>In 2013:</u>

Review by Committee members (Kotz, Brandt, Bitner, Gelbmann) and staff (Maas)

Revisions suggestions not formally approved by the **Policy Board**;

Membership process;

New Policy Board changes (10.23.2014);

Revised Draft to be posted in **early March 2015** on MetroGIS website for review;

Submittal for approval at Annual **Policy Board** meeting (04.30.2015);

Changes must be approved by the **Policy Board**;



Current Approved Version **07.25.2012**



10: Legal Agreement

Current Legal Agreement between the Seven Metropolitan Counties and the Metropolitan Council will sunset on <u>December 31, 2015</u>;

Legal Agreement to be replaced by a **Memorandum of Agreement** (or comparable document);

Not specifically focused on just the parcel data;

Highlight the mutual benefit of continued partnership and collaborative work

MetroGIS staff (develop a draft)
County Managers + MetCouncil staff review and shape

Review and approval at **Annual Policy Board** meeting (April 30, 2015);

Review and approval at **Annual Policy Board** meeting (April 30, 2015);



11: Data Standardization Discussion

Current initiatives (regional and state):

Parcels, address points data, road centerlines, etc.

Demonstrating the persistent need for data standardization;

Appropriate and realistic roles for:

Local, city, county, regional and state actors

A single solution will not fit all the datasets and the needs;

Goals:

Clarity of role(s) of each participating actor;

What resources (funding/personnel/etc/) are needed to fulfill the roles;



12: Next Meeting: March 26, 2015

Metro Centerline stakeholder input results

13: Adjourn